2020 Bike Program Update

CSCC 15 September 2020 Kate Brady





Summary

- Policies
- Crossings
- Bike Lanes
- Public Engagements in process
- Grants



Policies

- Complete Streets
- Midblock Trail Crossings
- ConnectCOS




Crossings

- Shooks Run Trail @ Fontanero
- Connector Trail @ Briargate
- Sand Creek Trail @ Chelton
- Contrails Trail @ Rangewood
- Rock Island Trail @ Paseo
- Sand Creek Trail @ Hancock

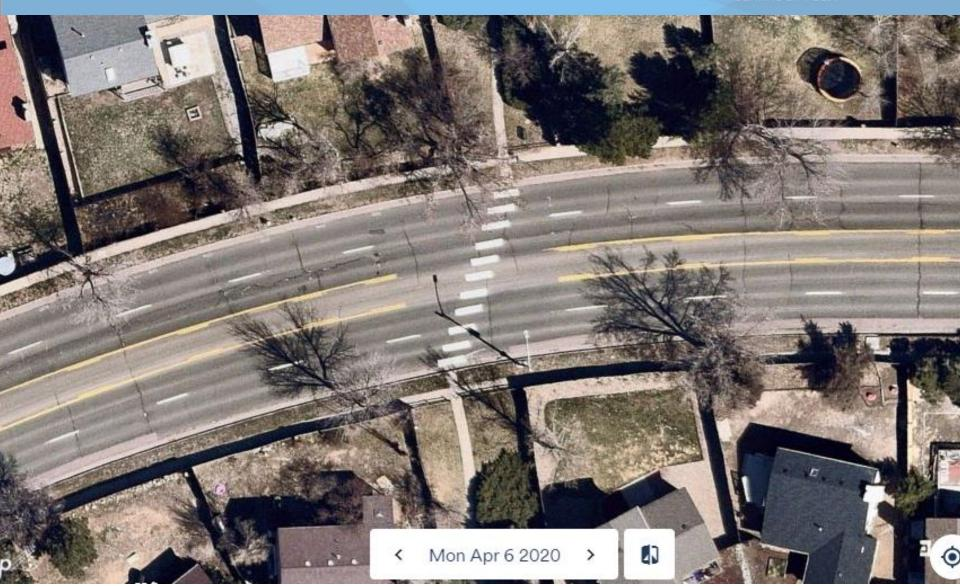
Shooks Run Trail @ Fontanero





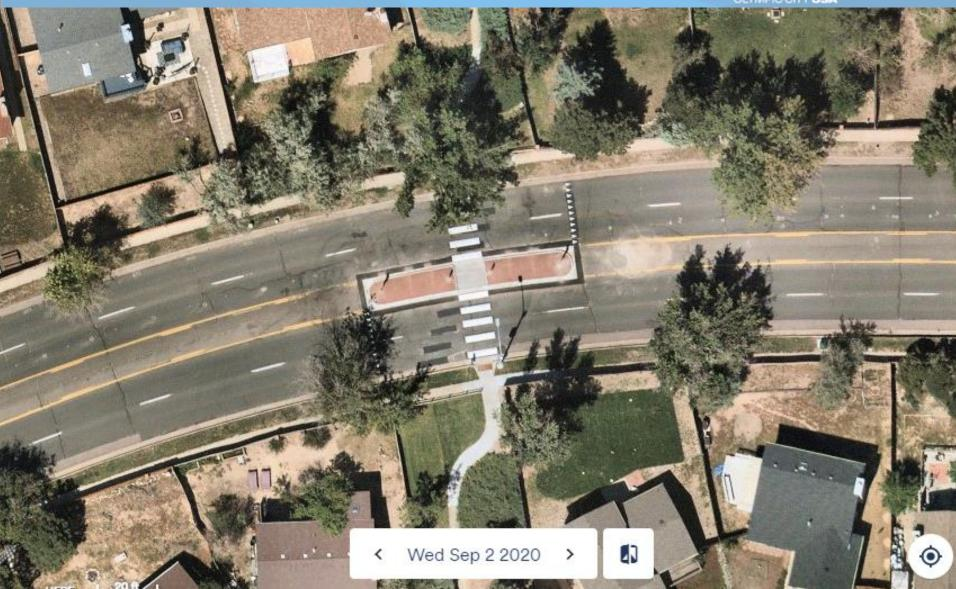
Connector Trail @ Briargate





Connector Trail @ Briargate





Connector Trail @ Briargate






Sand Creek Trail @ Chelton COLORADO SPRINGS





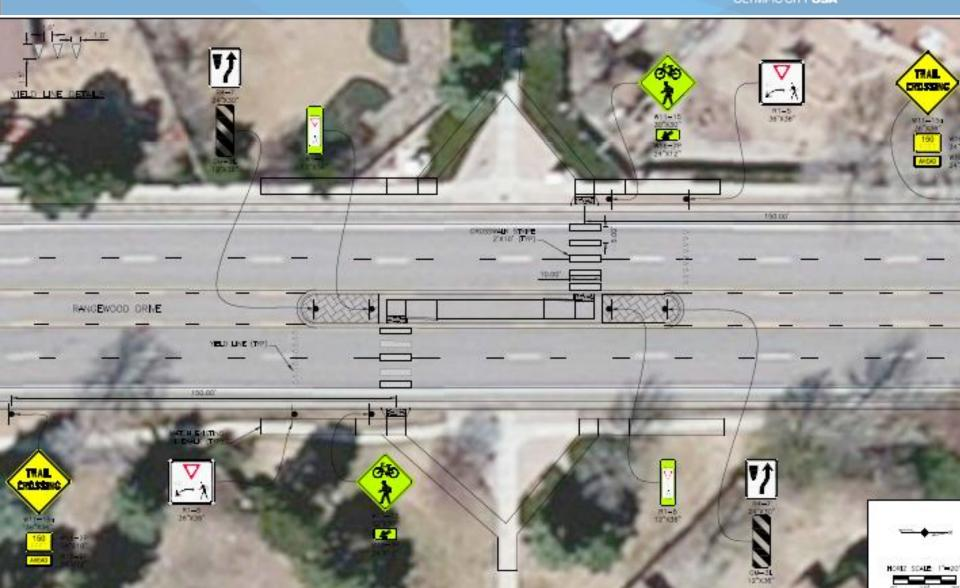
Contrails Trail @ Rangewood






Contrails Trail @ Rangewood





Rock Island Trail @ Paseo







1-4 1-13 1-11 1-12 1-15 26 1-23 1-20 ROCK BLAND TRAIL PATTY JEWETT GOLF COURSE 1-25 TRAL MAP PASEO RIGHTLAND STOP PASEO LBHIT MUST CONSTITUTION TURN PIGHT CONSTITUTION ONLY RESET TO **FEMOVE** REMOVE SIGN POST R3-7R RESET PANELS RESET TO STA 13445 STA 13450 RESET PANELS W11-15 ON NEW POST Dirth I DIO REMOVE CHOOL. 3D400. 206 19E 1-t 1-24 55-2 REMOVE 907430 1-5 1-14 LINKT BEGIN 擬/ R9-3 1-18 W11-15 1-6 MOUNT FACING RESET TO REMAIN STA 13+30 RESET TO 1 STA 13+25 RESET 12+00 4400 ON3-L 15+00 SOLID WHITE CROSSWALK 12" SOLID WHITE D FT X B FT BARS) STOP BAR 4" SOLID DOUBLE +17 YELLDW CENTERLINES MATCH EXISTING PAVEMENT MARKINGS 12" SOLID WHITE STOP BAR APPROX 14+80 INSTALL ADJACENT TO 11' LANE EXISTING RI-1 STOP SIGN 13'LANE 1-21 PASED RD 8" SOLID WHITE CHANNELIZING LINE 10' LANE 16" LANE LANE 1-2 12" SOLID WHETE STOP BAR REMOVE APPREX 14+85 1-05 STOP AHEAD ONLY EXISTING. 1-13 INSTALL ADJACENT TO RIGHT ARROW EXISTING RI-1 STOP SIGN 1-3 CONSTITUTION 11-12 1-16 1-25 1-26 1-17 1-12 1-12 8" SOLID WHITE SOLID WHITE 1-8 CHANNELIZING LINE RIGHT ARROW 13+76 8" SOLID WHITE R_{ν}^{μ} CHANNELIZING LINE SOLID WHETE RIGHT ARROW REMOVE APPROX 14+93 1-8 MATCH LOCATION OF EXISTING RIGHT ARROW 90 90109 1 8" DOTTED WHITE EXTENSION LINE 1-23 NOTES: REMOVE EXISTING RIGHT ARROW ALL WORK SHALL BE PERFORMED IN ACCORDANCE WITH THE LATEST EDITIONS OF RESET TO STA 13+28 MATCH EXISTING THE MANUAL ON UNIFORM TRAFFIC CONTROL DEVICES (MUTCO), THE COLORADO SUPPLEMENT PAVEMENT MARKINGS TO THE MUTCO, AND THE CITY OF COLDRADO SPRINGS TRAFFIC ENGINEERING SIGNAGE &

PAVEMENT MARKING QUIDELINES.

2. SIGNS NOT IDENTIFIED ON THESE PLANS ARE TO REMAIN IN PLACE.



Sand Creek Trail @ Hancock COLORADO SPRINGS



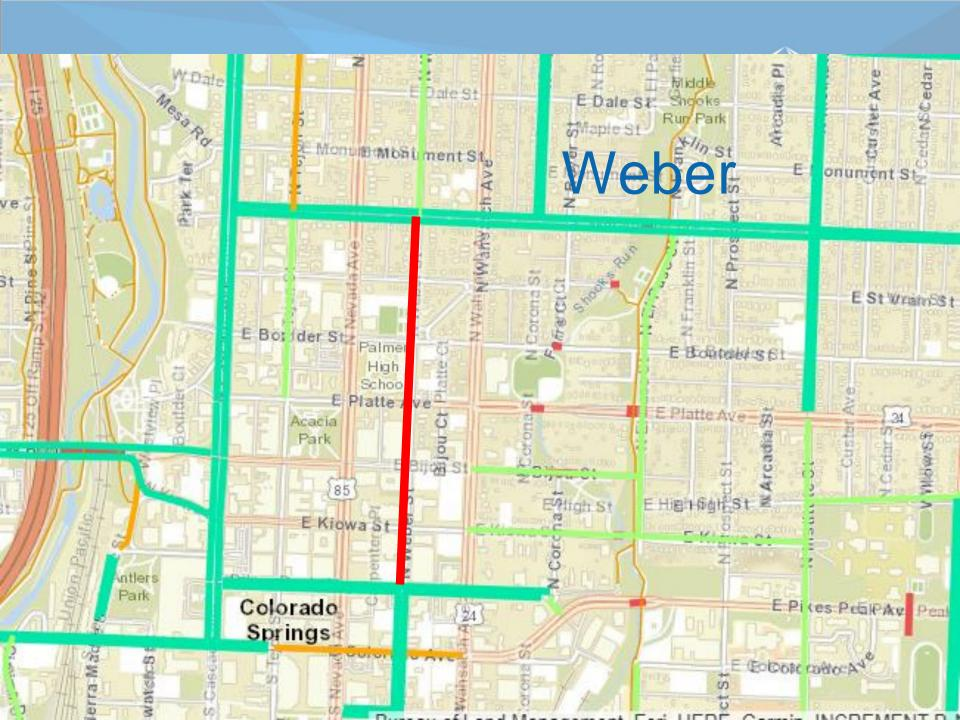


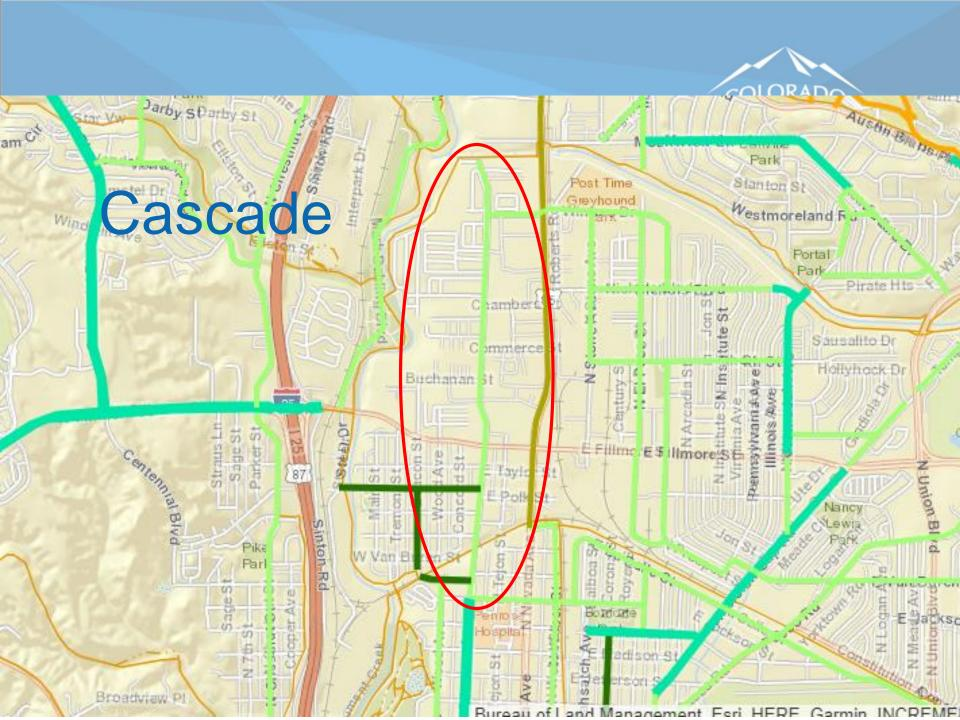


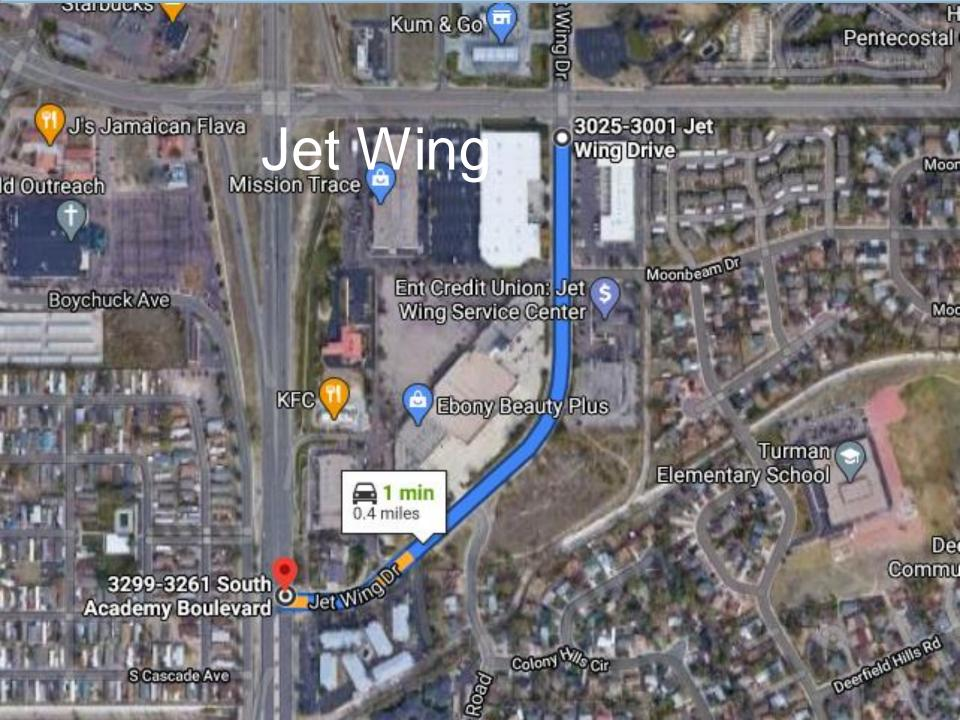
Bike Lanes



- Weber
- Cascade
- Jet Wing
- Van Buren
- Mesa
- Meadowland
- Improvements

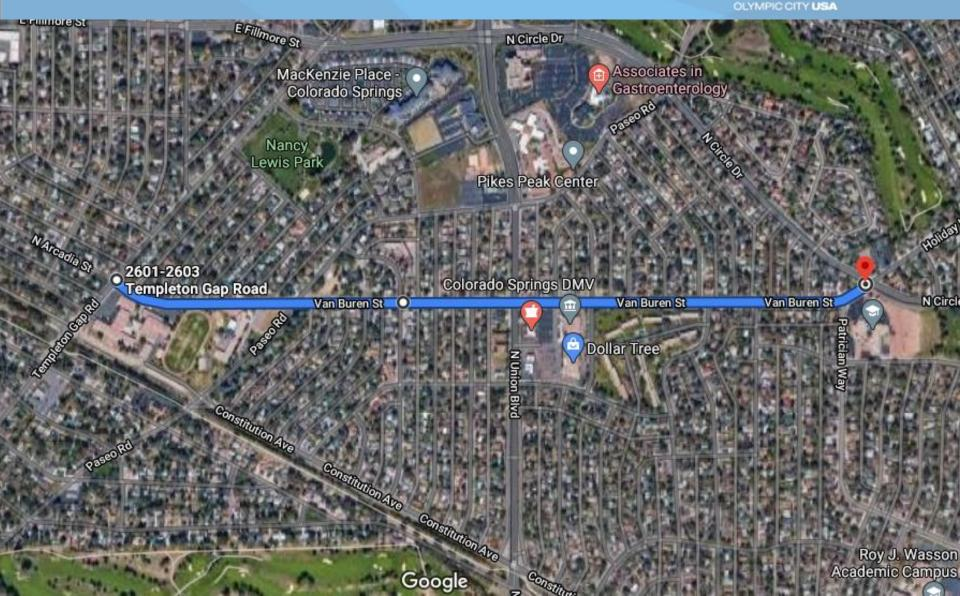






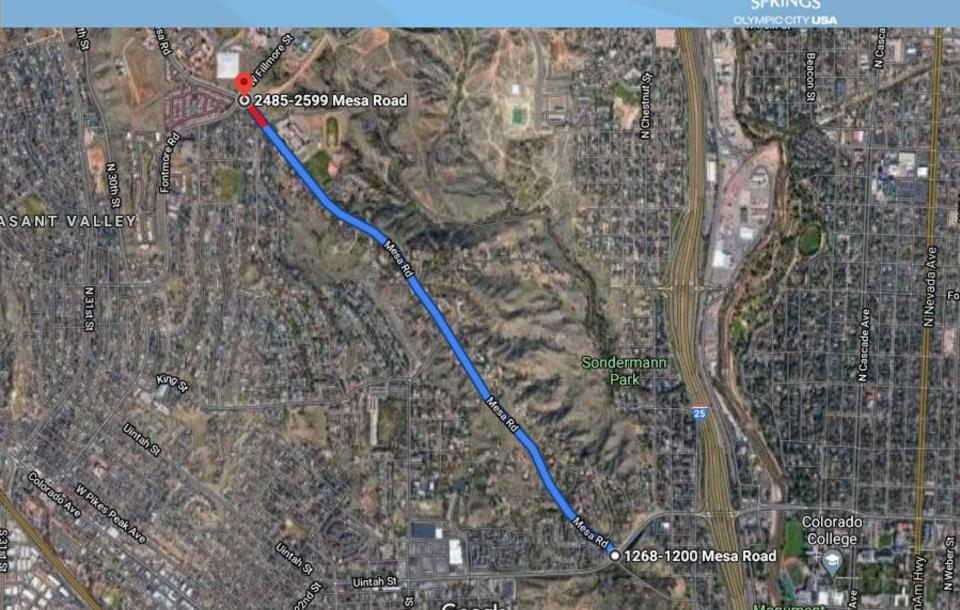
Van Buren





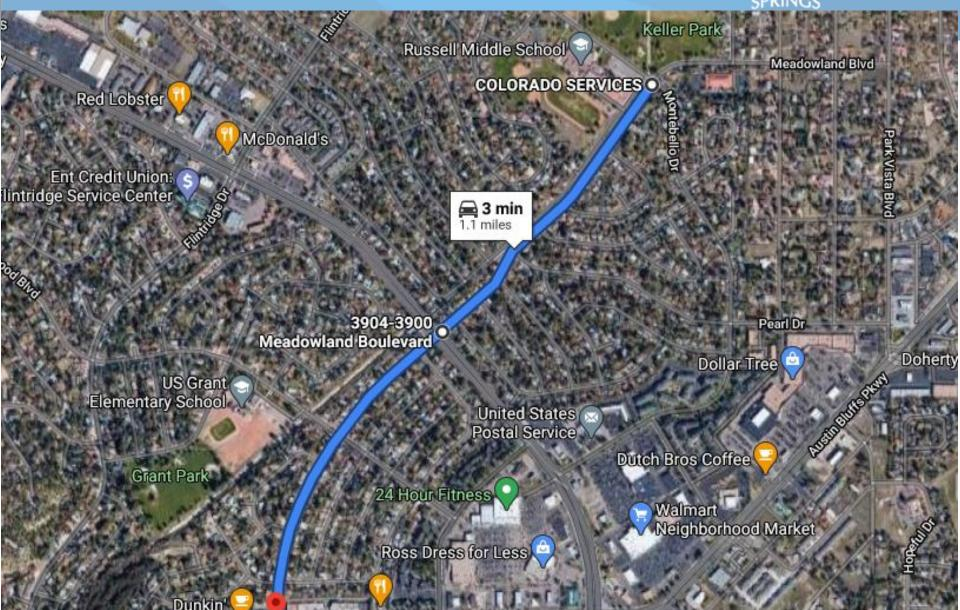
Mesa Rd





Meadowland





Intersection Improvements



- Mesa @ Fillmore
- Jet Wing @ Fountain
- Vickers @ Academy
- Flintridge @ Academy



Analyses or Public Engagements in Process

- Chelton & Hancock
 - Update
- Cascade Ave Downtown
 - Colorado to Rio Grande



Grants--\$664.5M granted

- PikeRide Station Expansion
- 31st & Pikes Peak Signalized Crossing
- Shooks Run Trail @ Uintah crossing
 - (plus short stretch of trail)
- Dublin Park Trail @ Dublin
- Rock Island Trail @ Murray

Chelton & Hancock COLORADO SPRINGS OLYMPIC CITY USA Troy Mill Rd Peterson Airpost Rei Valley Hi Golf Course & Silver Spruce Golf Course (24) 24 STRIVA Colorado Springs SOUTHEAST Airport SPRINGS Hancock Expy

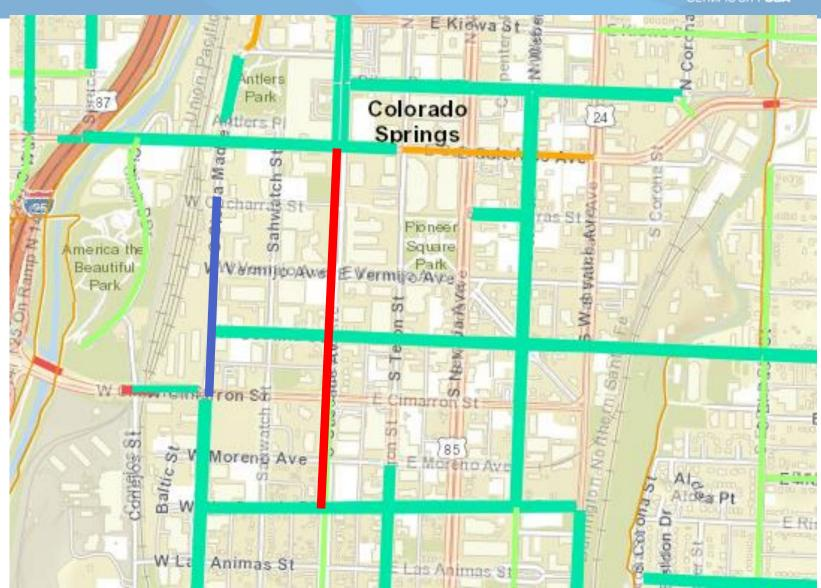
Cascade Ave SW Downtown





Cascade Ave SW Downtown







Questions

Kate Brady
Sr Bicycle Planner
Public Works

Katherine.brady@coloradosprings.gov

719.385.5437